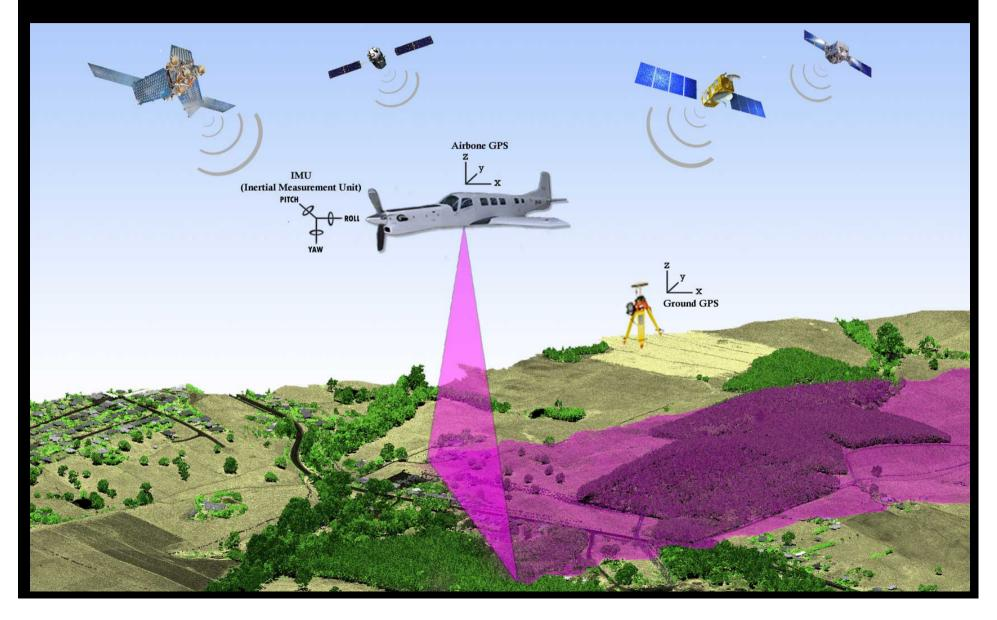
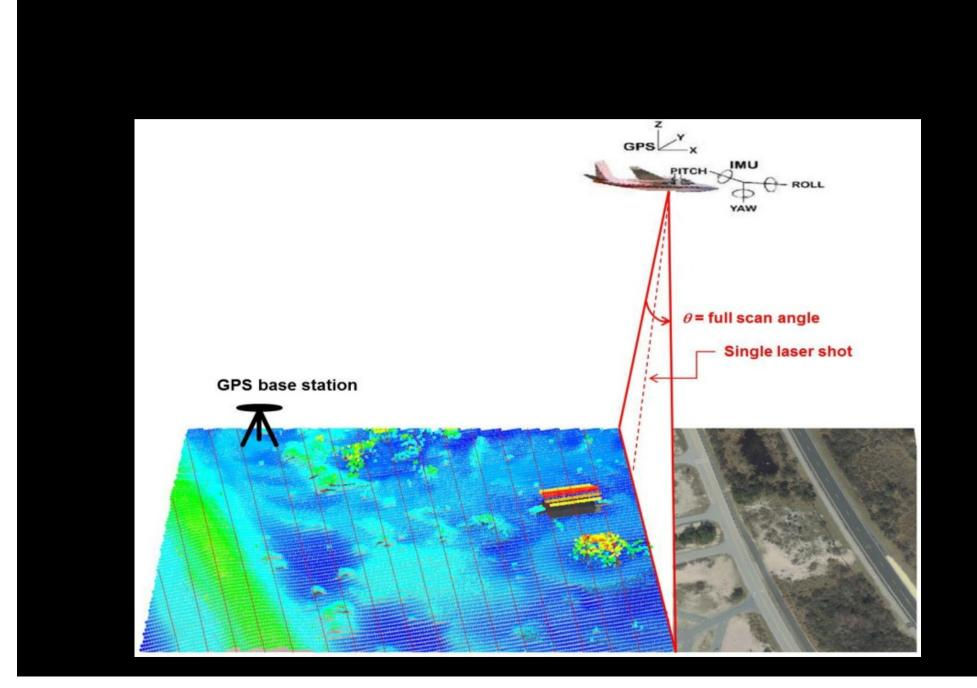
Emerging Geospatial Applications

Technologies - Applications

- Lidar
- 3D GIS
- BIM +GIS
- Mobile Mapping
- UAS
- Crowd Sourcing
- Geo ICT
- Smart Habitats (Smart Cities and Smart Villages)
- Climate Change
- Geo DSS

LIDAR





3D GIS











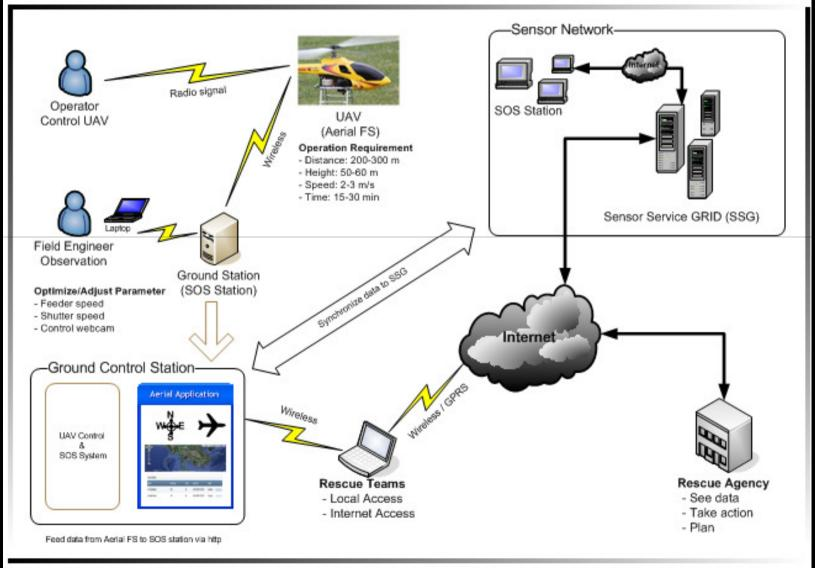




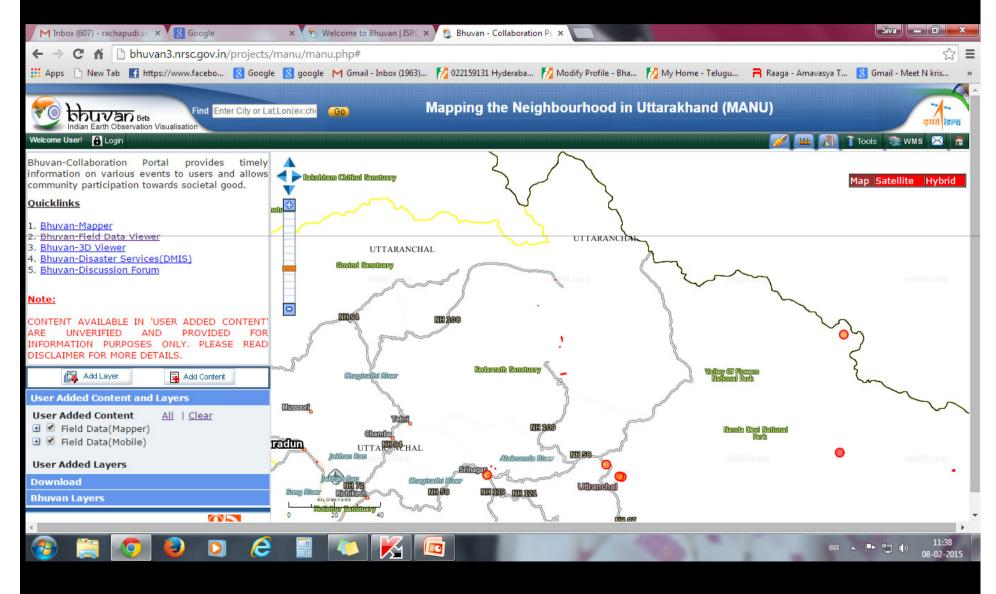
Mobile Mapping - Railways



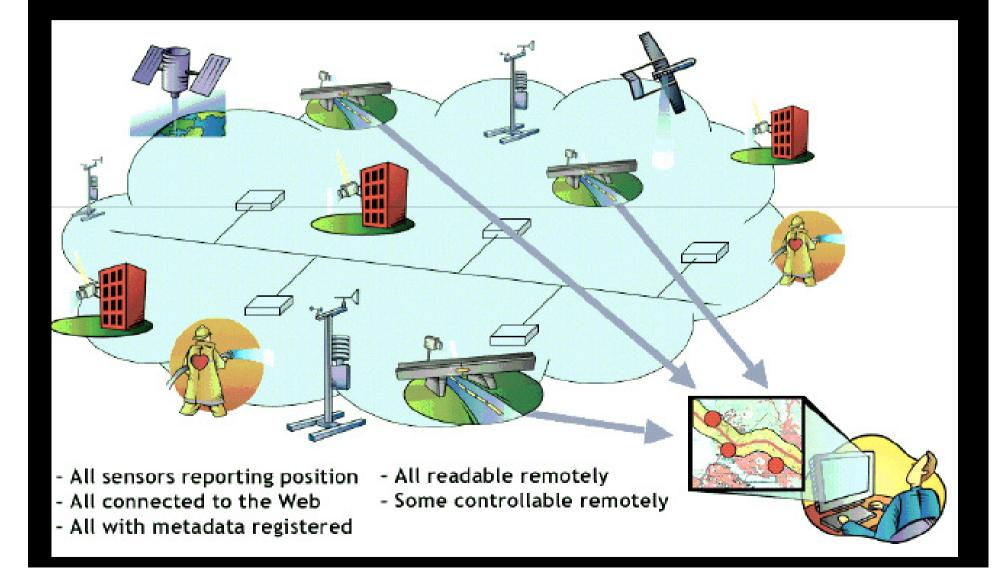
UAS – Real time Monitoring



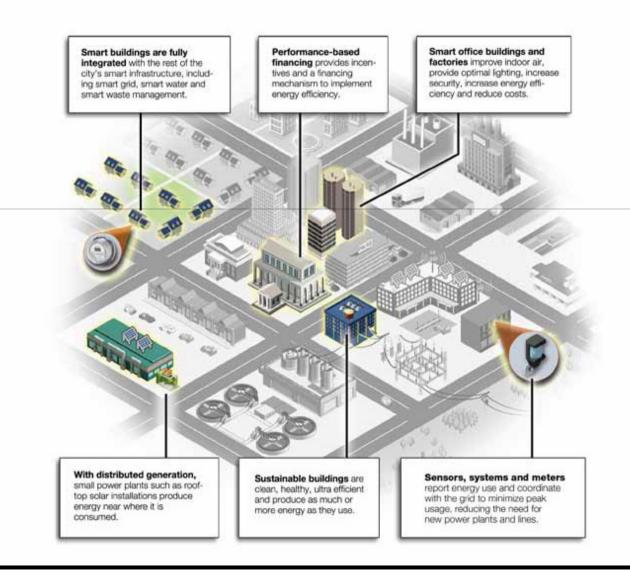
Crowd Sourcing



Geo ICT – Sensor Web




Smart Habitat



Smart Habitat




Climate Change



Tsunami - 2004 IRS P6 AWIFS Data

18 December 2004

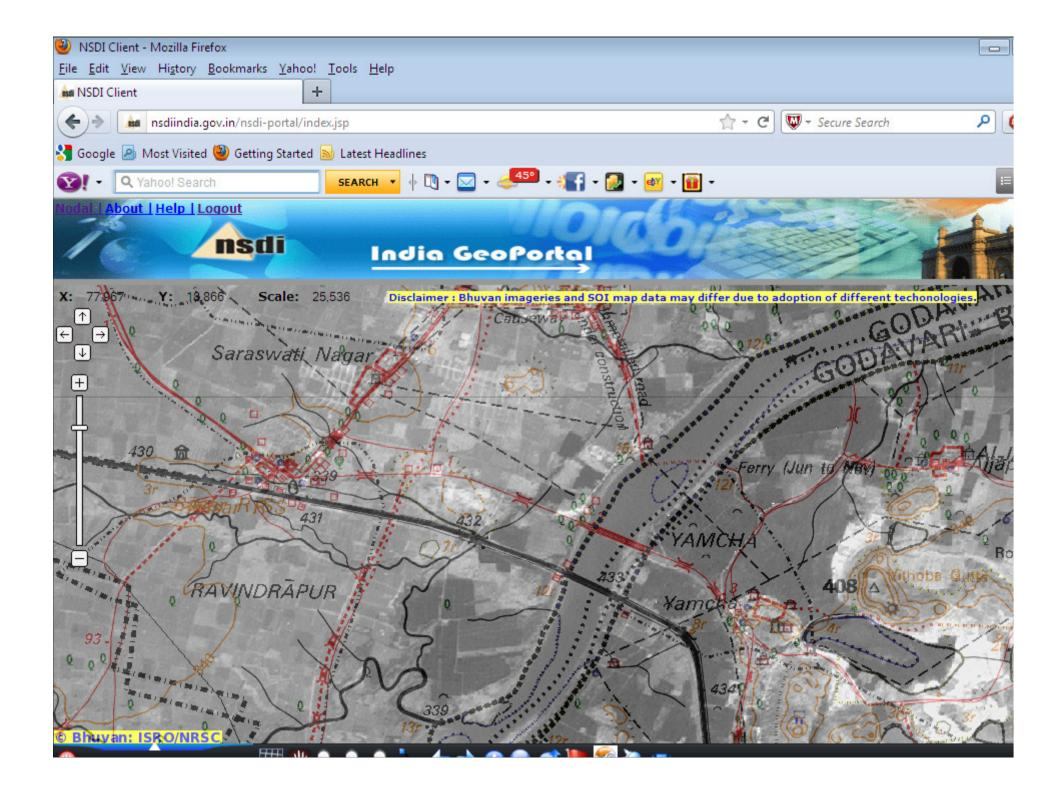
28 December 2004



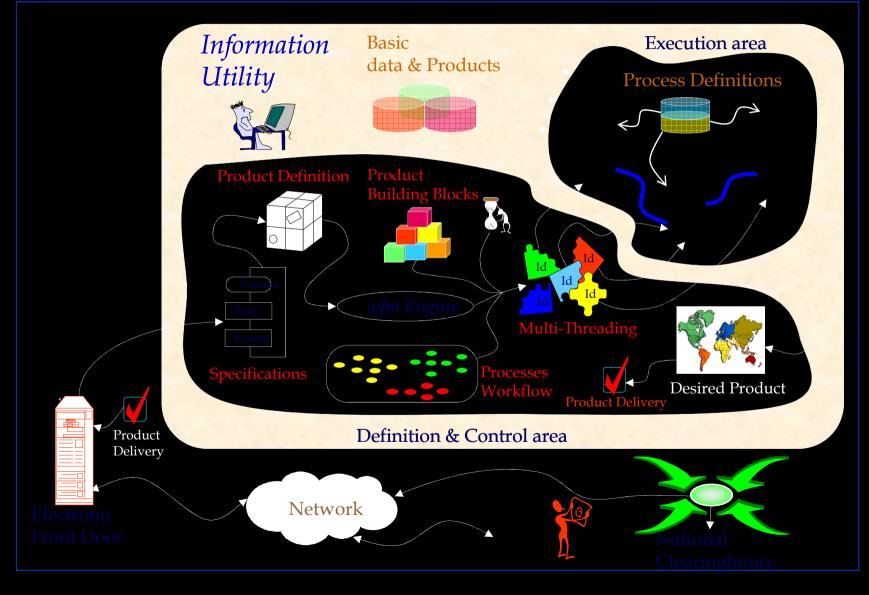
Geo DSS

DISSEMINATION OF VILLAGE INFORMATION TO COMMON MAN THROUGH TOUCH SCREEN KIOSKS IN LOCAL LANGUAGE





Indian NSDI perspective



Let us work towards a SAARC SDI & SAARC GIS